

Mayor Ashley Felice
Deputy Mayor Mark Hamilton
Committeeman Mike Choi
Committeewoman Stacey Ewald
Committeeman Mark Lois



2023 NJDOT Local Aid Infrastructure Fund Grant

Pedestrian Safety and ADA Improvements

Presentation by
Township Engineer
John Ruschke, P.E.
August 15, 2023

Objective

- Safety and accessibility are a priority
- ADA compliant curb ramps
- Turning radius improvements
- Visibility enhancements
- New concrete curbs
- Road, sidewalk, and lawn restoration



Summary

- Application Date January 10, 2023
- Award Date March 15, 2023
- Grant Amount \$375,000
- Estimated Construction Cost \$425,000
- 14 Crosswalks (11 Locations along Fairmount Avenue)



Process

- 1. August 15, 2023 Authorization to Advertise for Bid Solicitation
- 2. August 16, 2023 Send Letter to surrounding Property Owners
- 3. August 30, 2023 Advertise Bid Solicitation (22 Days)
- 4. September 21, 2023 Receive Bids
- 5. September 26, 2023 Award Bid
- 6. October 11, 2023 Pre-Construction Meeting
- 7. November 13, 2023 Approximate Construction Start
- * Dates are approximation and subject to change depending on NJDOT Approval, Morris County Approval, meeting schedules, publications, legal requirements, weather, etc.



Fairmount Avenue Crosswalks

- 1. Runnymede Road North (1)
- 2. Ramapo Trail (2)
- 3. Rockledge Trail (1)
- 4. Runnymede Road South (2)
- 5. Tanglewood Lane (1)
- 6. Mohawk Trail (2)

- 7. Birch Hill Drive (1)
- 8. Stonewyck Road (1)
- 9. Sunset Terrace (1)
- 10. Mountainview Road (1)
- 11. Nicholson Drive (1)
- (X) Number of crosswalks

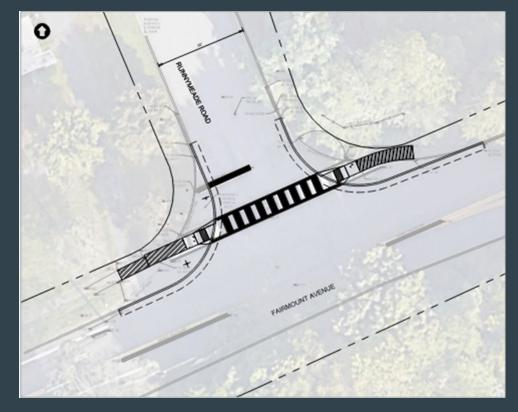






1. Runnymede Road - South (1)


- 1. New ADA Ramps
- 2. New RSIS compliant curb radii
- 3. Reduced length of crosswalk for safety
- 4. Residential Driveway Access to Fairmount Avenue Removed (County Requirement)
- 5. New Posts and Signage





2. Ramapo Trail (2)

- 1. New ADA Ramps
- 2. Curb extension for Level Access
- 3. Tree trimming to improve sight distance
- 4. Stop Bar moved
- 5. New Posts and Signage





3. Rockledge Trail (1)


- 1. New ADA Ramps
- 2. Curb extension for Level Access
- 3. Re-alignment of Catch Basin
- 4. New Posts and Signage





4. Runnymede Road – South (2)

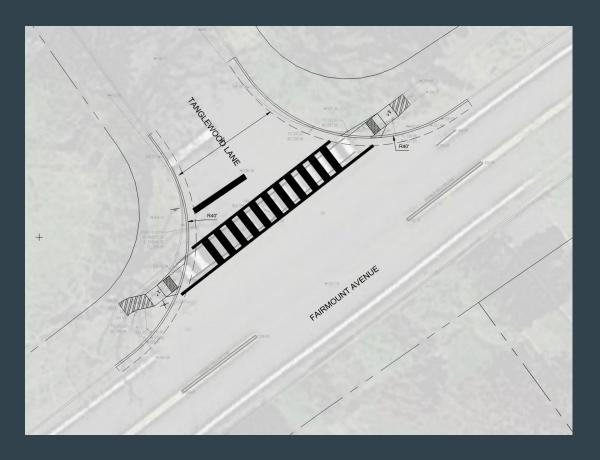
- 1. New ADA Ramps
- 2. New Island
- 3. Reduced length of crosswalk for safety
- 4. Curb extensions on both sides
- 5. Stop Bar moved
- 6. More controlled intersection
- 7. New Posts and Signage





5. Tanglewood Lane (1)

- 1. New ADA Ramps
- 2. Curb extension with wide radii
- 3. Stop Bar moved
- 4. New Posts and Signage





6. Mowhawk Trail (2)

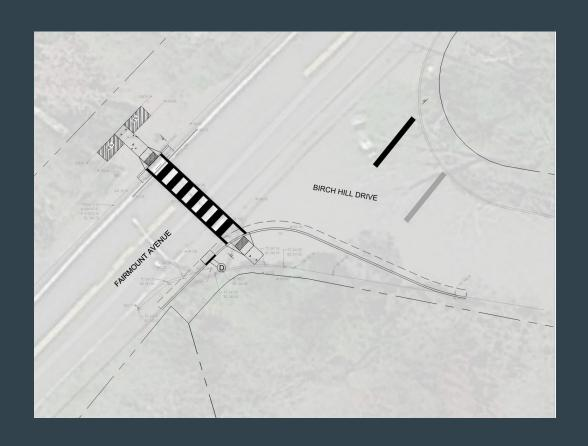
- 1. New ADA Ramps
- 2. Crosswalk relocated for safety
- 3. Curb extensions for Level Access
- 4. Re-alignment of drainage structure
- 5. Stop Bar moved
- 6. New Posts and Signage





7. Birch Hill Drive (1)

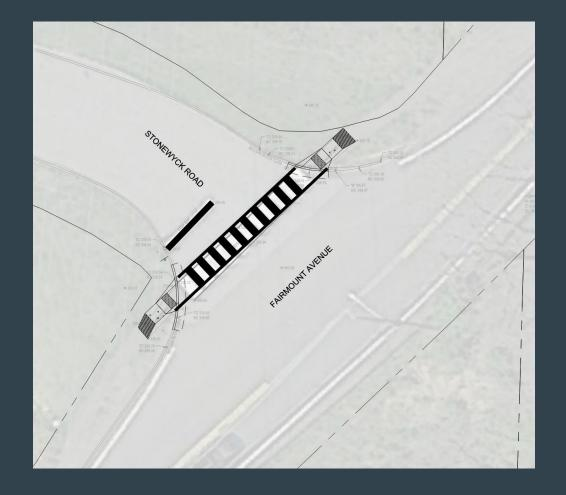
- 1. New ADA Ramps
- 2. Curb extensions for Level Access
- 3. Re-alignment of Catch Basin
- 4. Stop Bar moved
- 5. New Posts and Signage





8. Stonewyck Road (1)

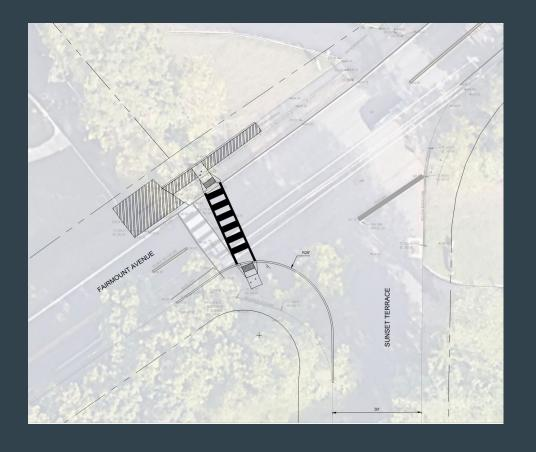
- 1. New ADA Ramps
- 2. Curb replacement where needed
- 3. New Posts and Signage





9. Sunset Terrace (1)

- 1. New ADA Ramps
- 2. Crosswalk realigned for safety
- 3. Curb extensions for Level Access
- 4. Sidewalk replacement for grade transition
- 5. New Posts and Signage





10. Mountainview Road (1)

- 1. New ADA Ramps
- 2. Realignment of crosswalk to improve sight distance
- 3. Curb replacement where needed
- 4. Elimination of crosswalk with poor sight distance
- 5. Eliminate sidewalk with steps and steep grades
- 6. New Posts and Signage





11. Nicholson Drive (1)

- 1. New ADA Ramps
- 2. New crosswalk location to improve sight distance
- 3. Curb replacement where needed
- 4. Tree removal for safety
- 5. Stop Bar moved
- 6. New Posts and Signage





Questions?

